Uiewer

-

00

D Q



OZARKS TRANSPORTATION ORGANIZATION A METROPOLITAN PLANNING ORGANIZATION

### BOARD OF DIRECTORS MEETING AGENDA

AUGUST 16, 2018 12:00 - 1:30 PM

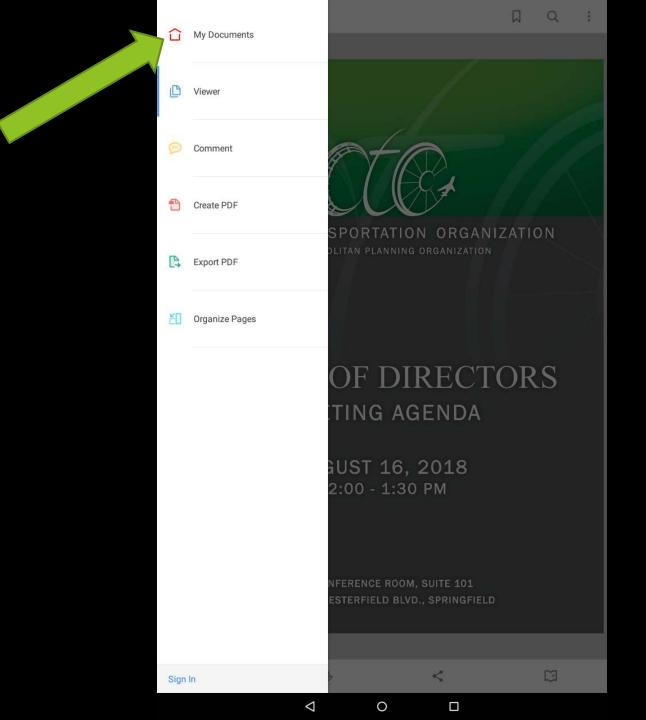
OTO CONFERENCE ROOM, SUITE 101 2208 W. CHESTERFIELD BLVD., SPRINGFIELD

0

<

D

 $\bigtriangledown$ 



	[.o		🔒 🤶 100°	% 🔲 9:59
Û	My Documents		×	Q :
	RECENT	LOCAL	DOCUMENT CLOU	D
/storage/e	mulated/0/Documents			
L	317D4A1C8DA54233B93D0. August 15, 2018 32.0 MB	A62119A378C_OTO_BOD_4	AgendaR_August2018.pdf_PDO0	C.pdf

D83096EE74364738B0A55AE6D58C3AD8\_OTODraftFY19-22TIP\_08012018\_BOD.pdf\_PDOC.pdf August 13, 2018 26.0 MB





FY 2019-2022 Transportation Improvement Program

**Ozarks Transportation Organization** 



### Transportation Improvement Program

- 4 year program of capital and non-capital surface transportation projects
- Reflect investment priorities established in *Transportation Plan 2040*
- Designed to make progress toward achieving performance targets
  - Including a description of the anticipated effect of the TIP toward achieving the performance targets, linking investment priorities to said targets
- Include projects that propose to use federal funding
- Contain regionally significant projects regardless of funding
- Be fiscally constrained

# **ONEDOT Approval**

# **BOD** Approval





Draft for Public Comment

Public Input prior to TIP Development

Project Solicitation

### Public Input

CC Links - Christian County Board for the Developmentally Disabled

- Extend OATS daily hours beyond 9:30 am to 6 p.m.
- Extend OATS service to weekends
- Other input received by OTO and shared with the Board throughout the year was also shared with TIP Project Submitters

### Public Comment

- Drafts available for Public
  - ► OTO Offices
  - ► OTO Website
  - Library Center
  - Library Station
  - ► CU Transit
  - MoDOT Southwest District Office
- Notice published in News-Leader
- Revised Draft made available halfway through 30-day comment period
- Review of Comments and time for public comment at August Board of Directors Meeting

## Public Comment

► No additional public comment received

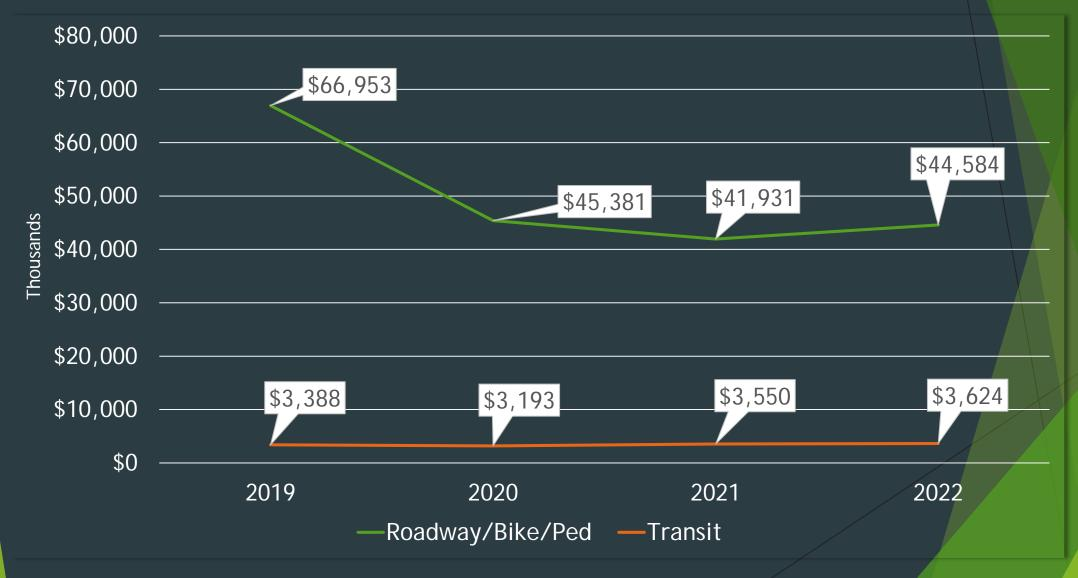
## **TIP Contents**

Introduction	Performance Based Planning	Status of Prior Projects
Aviation	Bicycle and Pedestrian	Roadways
Transit	Financial Capacity	Regulations and Certifications
	Public Input	

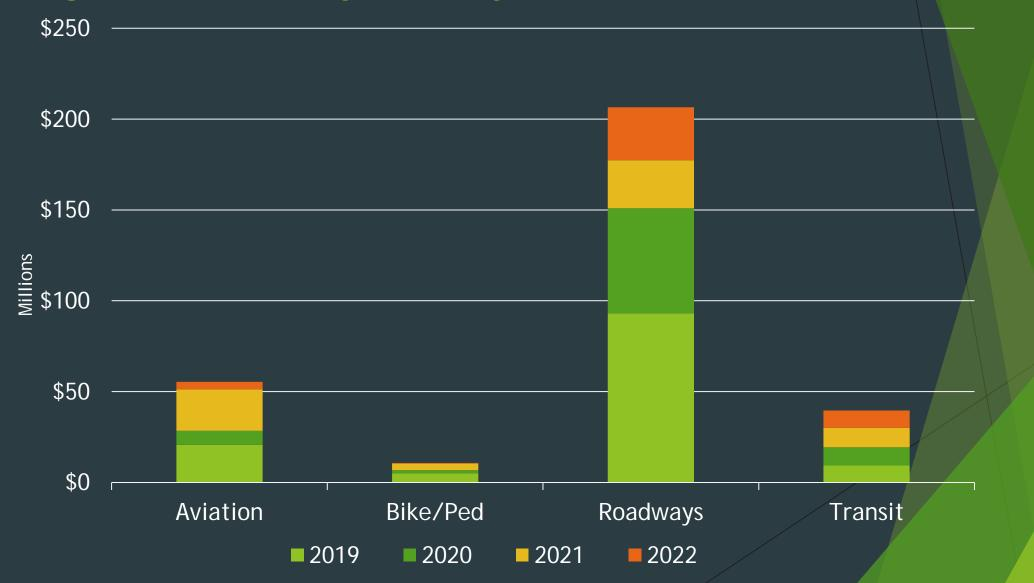
## **TIP Contents**

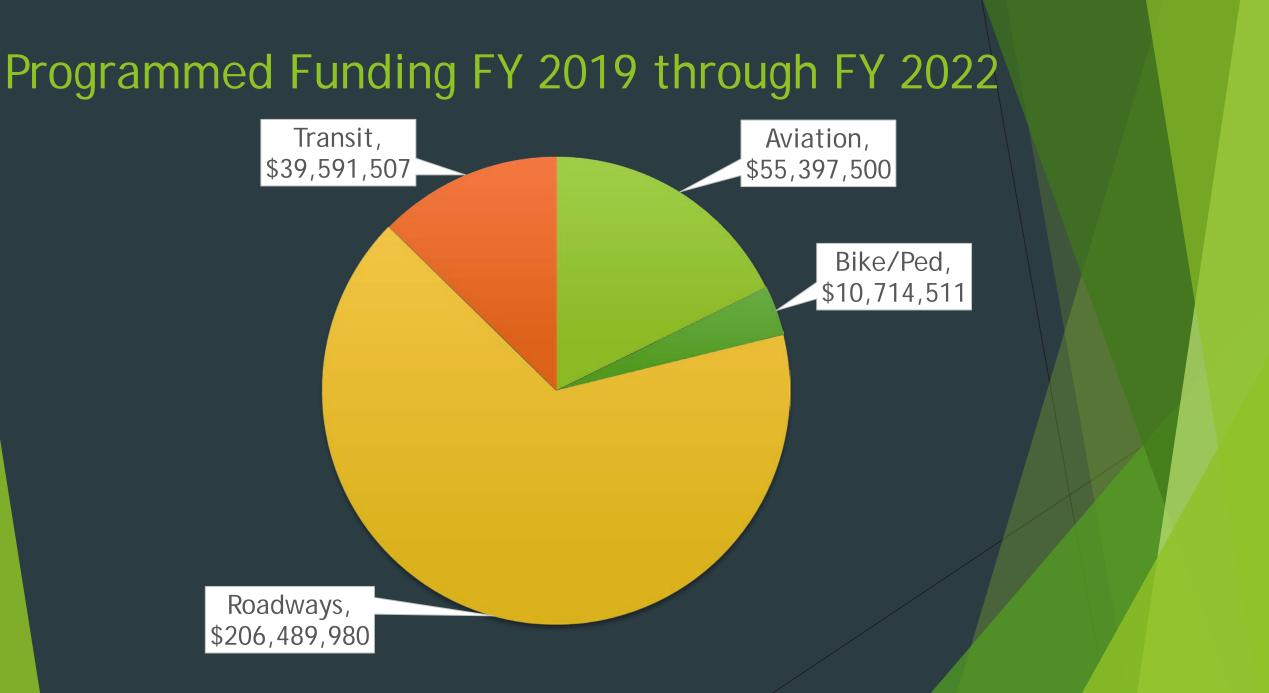
Introduction	Performance Based Planning	Status of Prior Projects
Aviation	Bicycle and Pedestrian	Roadways
Transit	Financial Capacity	Regulations and Certifications
	Public Input	

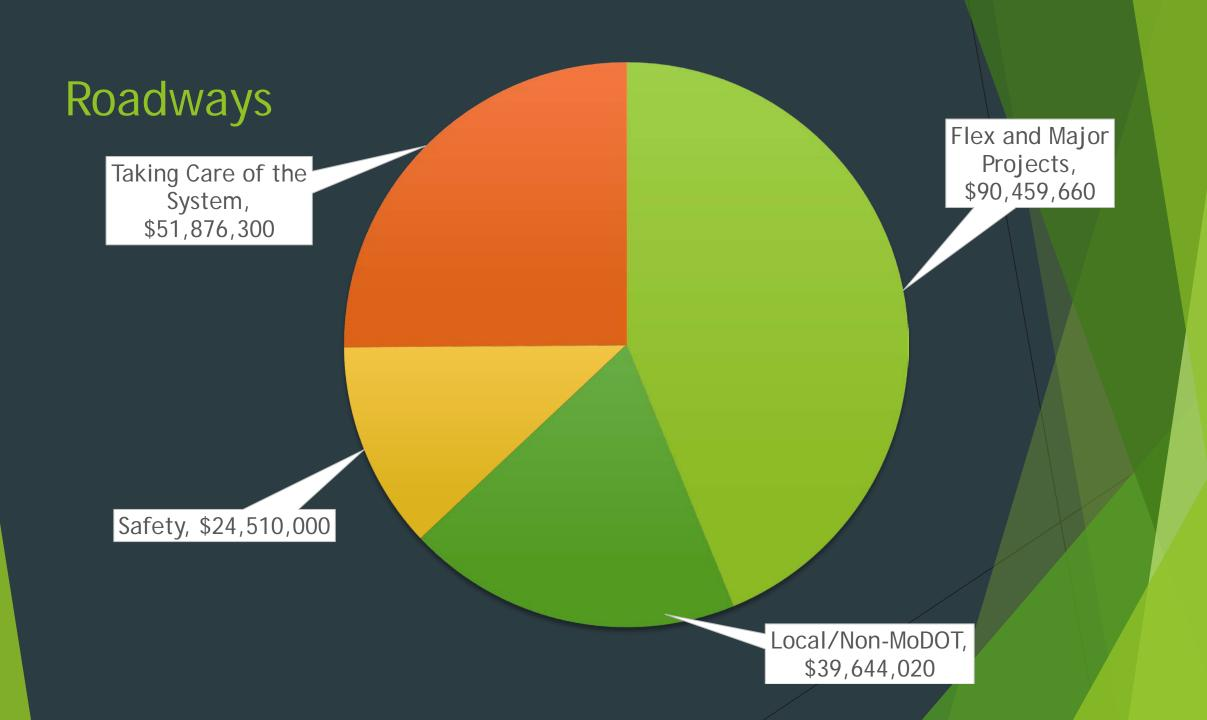
### State and Federal Revenue 2019-2022



### Programmed Projects by Year







## Scoping \$5.289m

Route CC/J/NN Capacity and Safety Improvements from Nixa to Ozark Route 14 from 160 to 65 Safety on Nicholas, Kearney, and Chestnut, I-44 Freeway Improvements on Route 60 East East-West Arterial from Campbell to Kissick Route 160 Capacity Improvements from Plainview to South St. Route 60 Roadway Improvements from FR 194 to West Route MM Improvements from I-44 to Morningstar Lane MM Railroad Crossing Improvements James River Capacity Improvements from I-44 to 65 I-44 Improvements I-244 Designation Safety and Operational Improvements on Glenstone and on Sunshine Route 65 from Route CC to Route 14 Route 65 Auxiliary Lanes and Capacity from Route 14 to Route F Route CC from Main to Pheasant Intersection Improvements at Sunset and Walnut on Kansas Intersection Improvements at West Bypass and Kearney

### 2017 Prioritization Programmed Projects



## 2018 Prioritization Programmed Projects

Operational and Safety Improvements at Various Locations	MO1806-18
Interchange Improvements at Routes 60 and 125	RG0901
Scoping for James River Freeway Capacity Improvements	SP1405-18A1
Scoping for Interstate Designation on Freeways	SP1709
Scoping for Safety and Operational Improvements on Glenstone	SP1801-18
Scoping for Safety and Operational Improvements on Sunshine	SP1802-18
US 60 Improvements Glenstone to 65	SP1907-19

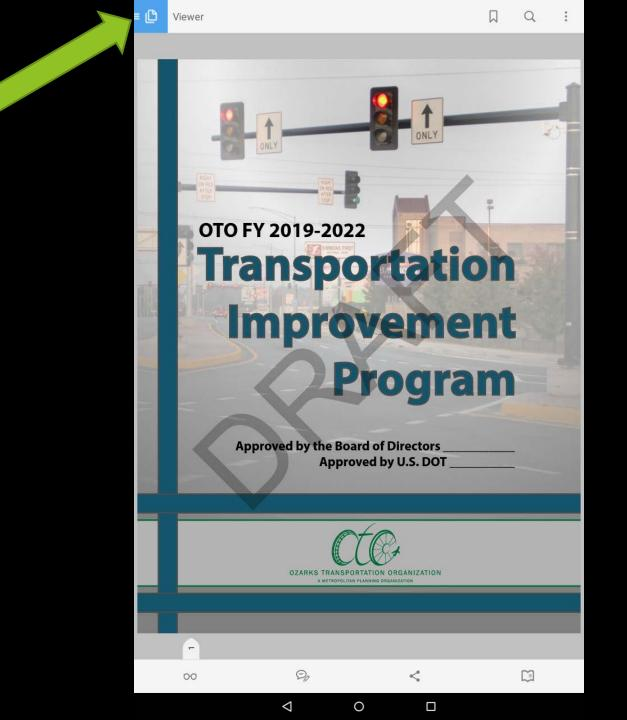
# Major Projects

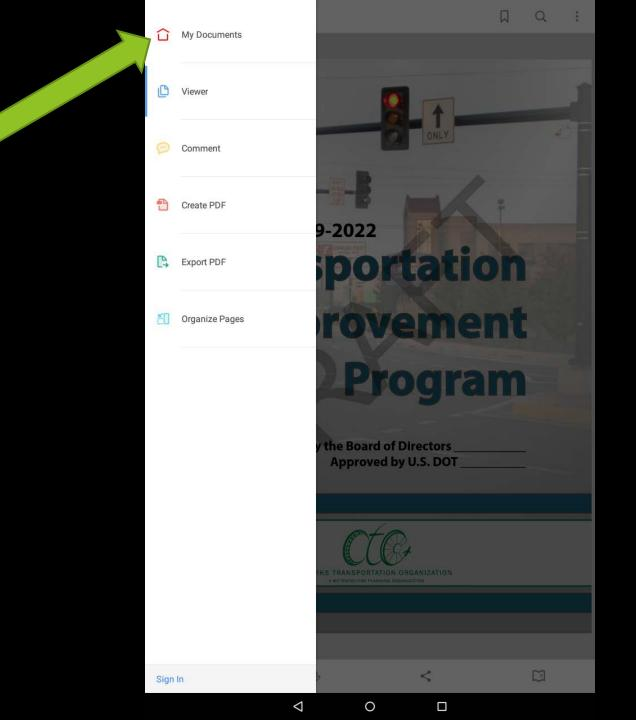
Kansas Extension	\$34,089,987
Route 125 and Route 60	\$15,380,000
Route 160, I-44 to FR 94	\$9,937,000
Route 14, Fort to Ridgecrest	\$8,516,000
Route 160, FR 94 to AB	\$7,956,000
Route 14, Westminster to Route 160	\$6,568,000
Route 160, AA to CC	\$4,908,000
Jackson Street, 16 <sup>th</sup> to NN	\$4,398,000
Jackson and NN	\$3,939,000
South Street, Route 65 to 3rd	\$3,724,000
South and 3 <sup>rd</sup> in Ozark	\$3,565,000
Campbell and Republic	\$2,948,000
Route 14 and Jackson	\$2,747,000
Route 160 at South	\$2,613,000
Republic Rd and Repmo Drive	\$2,305,000
160/Tracker and 160/Northview	\$2,001,000
ITS Improvements	\$1,660,000
Republic Road Widening	\$1,500,000



### Updates Since Draft TIP at TPC


- ► US DOT Comments
  - Minor text updates
  - Suggested separating Scoping projects (next TIP)
- MoDOT Comments
  - Corrected programming on a few projects
- OTO Staff Revisions
  - Corrected programming on a few projects
  - Added MoDOT 5339 contribution to CU Available funding
  - Finalized funding projections to match STIP





	<b>∟</b> [₀0			🛜 100% 🗖	9:59
≣ û	My Documents			Q	* *
	RECENT	LOCAL	DOCUMEN	NT CLOUD	
/storage/	emulated/0/Documents				
317D4A1C8DA54233B93D0A62119A378C_OTO_BOD_AgendaR_August2018.pdf_PDOC.pdf August 15, 2018 32.0 MB					

B83096EE74364738B0A55AE6D58C3AD8\_OTODraftFY19-22TIP\_08012018\_B0D.pdf\_PDOC.pdf August 13, 2018 26.0 MB





-

00

 $\Box \circ :$ 



OZARKS TRANSPORTATION ORGANIZATION A METROPOLITAN PLANNING ORGANIZATION

### BOARD OF DIRECTORS MEETING AGENDA

AUGUST 16, 2018 12:00 - 1:30 PM

OTO CONFERENCE ROOM, SUITE 101 2208 W. CHESTERFIELD BLVD., SPRINGFIELD

0

<

D

 $\bigtriangledown$